

Department of Water Resources

2023 Annual Progress Report On the Program for Public Information Element of the Community Rating System

April 2024

by and for the PPI Committee

Contents

Background	3
The Program for Public Information Committee	3
Target Areas	4
Target Audience	4
Flood Insurance Data	4
Flood Insurance Analysis	8
Topics and Messages	9
Know Your Flood Hazard	9
Flood Insurance	
Risk Rating 2.0	
Flood Mitigation Measures	
Evaluation	
Outreach Projects that were not implemented	
Other Public Information Initiatives	
Flood Response Preparations	
Annual Evaluation Update	
Additional Outreach Discussion (Projects not on Tables)	
Levee Accreditation	
Adoption	
Attachments	

Sacramento County Program for Public Information

A public outreach component of the National Flood Insurance Program Community Rating System

Background

The focus of this program is communication of flood risk and mitigation in unincorporated Sacramento County. The Program for Public Information (PPI) is a requirement of the FEMA National Flood Insurance Program Community Rating System (CRS); in which, the County is very well rated. This rating provides up to 40 percent discount on flood insurance premiums for our constituents.

The message is important but there are so many ways to communicate these days. One might argue that we live in an age of too much communication, so how do we reach people with this message? The ways with which people communicate is so different today compared to when the County first joined CRS. The committee seeks to understand the key messages and to explore ways to make those messages resonate with the public. People should know the flood risk to their home, place of business, and any other structures of value to them. They should understand how to mitigate the flood hazard, the primary measure being flood insurance.

The PPI Committee recently met to discuss the effectiveness of outreach measures and to consider ways to revise and improve.

Only about 29 percent of properties in the FEMA Special Flood Hazard Area have flood insurance. As of September 2023, there are 5,439 National Flood Insurance Program (NFIP) policies in unincorporated Sacramento County, this is 15 percent less than a year ago. For most, it would be very difficult to recover from a flood if an owner is not insured.

On November 10, 2015, the Board approved Resolution #2015-0864 continuing the County's participation in the National Flood Insurance Program Community Rating System, including continued efforts in the PPI and the Repetitive Loss Area Analysis (RLAA).

The Program for Public Information Committee

Committee Meeting Attendees 9/27/23

- Kevin Siu County DWR (Floodplain Management Section)
- Matt Robinson County DWR (Public Information Officer)
- Allison Benevento Bender Insurance Solutions (Local Insurance Agent)
- > Joyce Dibble Floodplain Resident and Flood Mitigation Participant (Homeowner)
- Kimberly Edwards Woodside HOA Board Member (Homeowner)
- Barbara McGowan Reclamation Districts (Flood Control)
- > Brian Messer HUB International (Local Insurance Agent)

Additional Participants

- Eugene Balinski County DWR (Floodplain Management Section)
- Cealleigh Moore Audacy (Media)
- Lonica Magina Floodplain Resident (Realtor)
- Joanne Lane Floodplain Resident (Lender)
- Kathleen Schaefer Office of the California Insurance Commissioner

A meeting invitation was sent to the group and asked for the committee members to participate in the 2023 PPI report for any updates that may need to be considered for future projects. During that time, County staff were drafting the 2023 annual update document. On September 27, 2023, a conference call was conducted to discuss the PPI report, review any changes, and to discuss possible items for 2023 (see Attachment M - Meeting Minutes 9/27/23). A PPI Committee meeting was then held on November 8, 2023, to finalize the annual PPI document for 2023.

PPI Committee meets at least twice: once to review the assessment and once to review the Program for Public Information document before it is sent to the governing body.

Target Areas

Target areas (focus areas or priority areas) in Sacramento County with concerns related to floods or floodplains. The target areas are:

- Federal Flood Zone Areas
- Local Flood Zone Areas
- Repetitive Loss Areas
- Areas Protected by a Levee
- Areas Protected by Dams
- Areas of recent Flood Insurance Rate Map changes (map revision areas)

Target Audience

- Property owners in the target areas
- Tenants in the target areas
- Realtors selling property in the target areas
- Insurance agents selling flood insurance in the target areas

Flood Insurance Data

The California Department of Water Resources Floodplain Management Office provided a snapshot of the policy data on September 2, 2023, which was compiled into the tables below.

This data is for NFIP policies only, as there is no practical way to obtain data on private flood policies.

Table 1 shows the NFIP policies comparing each flood zone designation and whether the insured structure is pre-FIRM or post-FIRM, meaning built before or after the date the County joined the NFIP and FEMA published the Flood Insurance Rate Maps (FIRM). It is important to note that some property owners pay much more for flood insurance than the averages shown here.

Pre-FIRM 9/2/2023 Post-FIRM 9/2/2023											
Flood Zone	Policies		Pre miums	A	verage		Policies		Pre miums	A	verage
Zone AE	1,295	\$	411,547	\$	317.80		495	\$	151,695	\$	306.45
Zone A	22	\$	16,367	\$	743.95		34	\$	16,044	\$	471.88
Zone AO	30	\$	15,644	\$	521.47		3	\$	1,594	\$	531.33
Zone AH	40	\$	23,765	\$	594.13		2	\$	946	\$	473.00
Zone AR	71	\$	12,235	\$	172.32		138	\$	22,623	\$	163.93
Zone A99	30	\$	18,489	\$	616.30		133	\$	108,034	\$	812.29
Zone X Std	2145	\$	1,101,829	\$	513.67		1001	\$	542,478	\$	541.94
Sum	3,633	\$	1,599,876	\$	440.37		1,806	\$	843,414	\$	467.01

Table 1	- Policies	by Flood	Zone (pre	and post FIRM)

Pre-FIRM means the insured building was constructed before March 1979; thus post-Firm means after that date. Pre and Post FIRM policies enjoy up to 40 percent discount thanks to the County's exceptional FEMA rating (under the CRS program).

Table 2 compares the number of policies in each flood zone to the number last year. The yearover- year (YOY) change implies a reduction of 15 percent, and since 2019 a reduction of 31.4 percent was observed.

	9/2/2023	7/2/2022	YOY	3/31/2019	'23-19
Flood Zone	Policies	Policies	change	Policies	change
Zone AE	1,790	2004	-10.7%	2157	-17.0%
Zone A	56	64	-12.5%	64	-12.5%
Zone AO	33	49	-32.7%	83	-60.2%
Zone AH	42	52	-19.2%	63	-33.3%
Zone AR	209	210	-0.5%	210	-0.5%
Zone A99	163	186	-12.4%	257	-36.6%
Zone X Std	3,146	3832	-17.9%	5095	-38.3%
Sum	5,439	6397	-15.0%	7929	-31.4%

Table 2 - Compare Total Policies by Flood Zone

The PPI Committee thought the reason for fewer policies might be:

- Some might have found policies with an insurer other than the national program
- The economic uncertainty over the past years leaves many short of funds
- For some the premium costs have increased forcing them to drop coverage Those with paid-off mortgages are no longer forced to purchase insurance

Table 3 is the number of policies, premiums, coverage <u>last year</u> broken out by type of structure.

Structure Type	Number of Policies	Total Premium	Insurance in Force
Single Family	4,578	\$ 2,806,046	\$ 1,436,104,400
2-4 Family	288	\$ 139,050	\$ 63,541,600
All other Residential	1061	\$ 397,165	\$ 162,534,800
Non-Residential	483	\$ 706,076	\$ 183,925,700
Sum	6,410	4,048,337	1,846,106,500

 Table 3 - Policy Breakdown on 7/2/22

Table 4 lists the number of policies, premiums, coverage <u>this year</u> broken out by type of structure.

	Number of	Total	Insurance in
Structure Type	Policies	Premium	Force
Single Family	3,735	\$ 1,859,245	\$ 1,178,830,000
Policies YOY change	-18.4%		
2-4 Family	245	\$ 84,929	\$ 55,197,000
Policies YOY change	-14.9%		
All other Residential	1033	\$ 199,578	\$ 170,295,000
Policies YOY change	-2.6%		
Non-Residential	437	\$ 303,940	\$ 168,883,000
Policies YOY change	-9.5%		
Sum	5,450	2,447,692	1,573,205,000
Policies YOY change	-15.0%		

 Table 4 - Polcy Breakdown on 9/2/2023 and Compare YOY

It is noted (comparing tables 2, 3 and 4) that the data from the state has some minor errors when comparing the sum. This should not be deemed significant to the purpose of this report.

Table 5 shows how the average annual premium has changed over the past year. It will be interesting to learn more about FEMA's Risk Rating 2.0 and how it is affecting flood insurance rates. Since NFIP requires a certain amount of revenue, if some are paying less, others must pay more. Again, averages don't paint the full picture.

	9/2/2023	7/2/2022
Single Family	\$ 497.79	\$ 612.94
Policies YOY change	-18.8%	
2-4 Family	\$ 346.65	\$ 482.81
Policies YOY change	-28.2%	
All other Residential	\$ 193.20	\$ 374.33
Policies YOY change	-48.4%	
Non-Residential	\$ 695.51	\$ 1,461.86
Policies YOY change	-52.4%	
All Policies	\$ 449.12	\$ 631.57
Policies YOY change	-28.9%	

Table 5 - Premium Average Per Policy

Table 6 shows the number of NFIP policies based on flood zone. The "sum requiring insurance" line at the bottom is only those flood zones in which flood insurance is required (excluding zone X and AR). Since there is no area designated AR, it is assumed those properties are adjacent to the Pocket Area, thus would be in flood zone X now.

Table 6 - Compare Building Coverage 9/2/2023

	9/2/2023		
Flood Zone	Policies	Properties	Coverage
Zone AE	1,790	6,142	29.1%
Zone A	56	749	7.5%
Zone AO	33	113	29.2%
Zone AH	42	746	5.6%
Zone AR	209	-	n/a
Zone A99	163	299	54.5%
Zone X	3,146	148,310	n/a
Sum	5,439		
Sum requiring insurance	2,084	8,049	25.9%

Again, it is noted that the total sum does not quite add up, on data from the state, compared to previous tables. This should not affect the comparison for this report.

Flood Insurance Analysis

Table 7 - Flood Insurance Analysis Recommendations

	Recommendation	Messaging Action	Proposed Schedule
1	Continue reviewing and updating tables above to see if a pattern can be derived. It was noted that insurance from private companies make this hard to fully evaluate.	None	NA
2	Discussion about flood insurance policies and how to understand when it is correct.	Talk to your insurance agent.	Continue to include in CUBS mailer in the Fall
3	Continue recommending flood insurance purchase	Work with Matt Robinson (PIO) or Supervisor's office to get meetings scheduled for Outreach Project (OP) OP12/OP16.	at least one meeting for FY23/24
4	Continue outreach for correct amount of insurance coverage. The committee discussed opportunities for encouraging residents to consider obtaining minimum policy coverage or lower rate rather than having no flood insurance at all.	Talk to your insurance agent. Include this new language in our mailers and on the website.	Continue annually.
5	Residents in the Special Flood Hazard Area may need a more direct message to increase the number of policies. The committee discussed the various flood risks and determined that it is feasible to target residents by geographic risk areas.	Directed focus to Delta communities. (close this and see item 6)	See item 6.
6	Outreach to levee protected communities as part of working with Delta Communities.	Include flood insurance information	Continue meeting with Delta communities
7	Identify audience for technical assistance and discusses the best way to reach that audience.	Explaining flood insurance.	Provide this service at Front Counter (OP7)

Public meetings each fall and winter should include messaging such as the thirteen points found on the DWR handout (Attachment H).

Topics and Messages

Table 8 Desired Outcomes (see Attachment T8)

Table 8 lists the ten desired outcomes from the public outreach. These are messages that Water Resources and the PPI Committee believe are important to remind and reinforce. It is important that each homeowner, tenant, business owner and non-profit organization understand their exposure to flood risk (meaning the probability of flooding and the depth and damage that could come from that flooding). The County Office of Emergency Services provides phone and text messaging in case of an emergency but because of the proliferation of cellular telephones and the lack of information in modern day telephone directories it is important that people sign up for this (search: Sacramento Ready) service. Other messages have to do with mitigating flood risk by buying flood insurance and outreach related to keeping our water clean.

The following six are required

- 1. Know your flood zone
- 2. Buy flood insurance
- 3. Sign up for emergency notifications
- 4. Protect your property
- 5. Get a building permit
- 6. Don't dump

Additional flood related messages (up to 4) could be credited if they are related to the topics of flooding, drainage, storm water, natural floodplain functions, or flood related hazards. The PPI committee have previously identified four additional messages that are specific to Sacramento County and have been provided to the public over the years on a consistent basis ranging from public service announcements to mailers and other media. The four community specific messages below will be treated herein as topics and are numbered for CRS tracking purposes.

- 7. Talk to your insurance agent about Zone X coverage
- 8. Call 311 to report flooding
- 9. Keep streams and ditches clean
- 10. Only rain down the drain

The PPI Committee reviewed the ten current topics and messages and offered no revisions.

Know Your Flood Hazard

The target audience is encouraged to learn about and to understand their flood hazard (topic 1). The best way to learn about the flood hazard at a particular address is to contact the County Floodplain Management Section at (916) 874-7517. There is much information available at <u>www.StormReady.org</u> and specific questions can be asked by clicking on Floodplain Information. Another great resource is the County's ALERT System on the Storm Ready page, this takes one to the stream and rain gauge web portal. For a broader picture, review the Sacramento County Watershed Management Plan as updated September 29, 2021 and is Appendix "I" of the Sacramento County Local Hazard Mitigation Plan. It is posted on <u>www.StormReady.org</u> under Watershed Management.

Flood Insurance

The homeowner's insurance policy does not cover flood. Flood insurance is a separate policy available from the National Flood Insurance Program run by FEMA (topic 2). Federal legislation in 2012 allowed private insurers to cover flood. Since then, the California Insurance Commissioner authorized several firms to sell flood insurance in the state. To learn more, simply do an Internet search for flood insurance in California.

Risk Rating 2.0

According to FEMA's risk-rating webpage www.FEMA.gov (search "flood-insurance riskrating"), or visit <u>https://www.fema.gov/flood-insurance/risk-rating</u>, this new rating method is effective for new policies beginning October 1, 2021 and renewals after April 1, 2022. Therefore, as of April 1, 2023, FEMA has fully implemented the National Flood Insurance Program's new Risk Rating 2.0 pricing approach.

FEMA states that "Risk Rating 2.0 leverages industry best practices and cutting-edge technology to enable FEMA to deliver rates that are actuarially sound, equitable, easier to understand and better reflect a property's flood risk."

While there are big changes with this new pricing approach, discounts to policyholders in communities who participate in the CRS will continue. Communities can continue earning NFIP rate discounts of 5% - 45% based on the CRS classification. However, since Risk Rating 2.0 does not use flood zones to determine flood risk, the discount will be uniformly applied to all policies throughout the participating community, regardless of whether the structure is inside or outside of the Special Flood Hazard Area.

Flood Mitigation Measures

Flood mitigation measures (topic 4) are categorized as structural or non-structural.

Structural measures are civil works project that keep floodwater away from properties. Sacramento Area Flood Control Agency with their state and federal partners have done an incredible job improving flood control for the urban areas of the County. For more information about levees and dams, one should go to <u>www.safca.org</u>. Other structural measures include storm drainage improvements, detention basins, and routine maintenance of those systems. Questions regarding drainage systems should be asked via telephone number 3-1-1.

Non-structural flood mitigation measures focus on reducing the risk of flooding by raising the floor of the building so that it is safely above the base flood elevation, directing surface water away from the structure, local flood-proofing such as berms and walls. Caution must be taken to not direct your drainage problem onto an unaware

neighbor. Property owners should seek advice and feel free to contact 3-1-1 with site-specific questions.

Of course, evacuation planning and flood insurance are important 'non-structural' flood mitigation measures also.

Evaluation

Measurements are not a requirement of the Community Rating System, still it is interesting. Though, it is difficult to know how much progress is being made because of the proliferation of private flood insurance in California. As discussed, there is no practical way to know the number of flood insurance policies that are not under the NFIP. It is believed that, like most forms of advertising, we must keep up the effort or people will simply forget about flooding. This is particularly true during years of drought.

Table 9 - Sacramento County Projects (see Attachment T9)

The Sacramento County Department of Water Resources outreach projects are listed in Table 9. There are fifteen listed projects based on input from the PPI Committee and focused on the desired outcomes listed in Table 8.

The PPI Committee reviewed Table 9, listing fifteen OP numbered projects, and determined that all of these are active and appropriate projects. The implementation, status, and recommendations can be found in the table.

Key County PPI Projects include:

- Brochure inserted with the County Utility Bill once each year
- Direct mail brochure to those addresses located in the FEMA Special Flood Hazard Area, local flood hazard area, and repetitive flood loss areas
- Storm Ready Booklet is available upon request and at various outreach projects
- Elected official flood insurance outreach at public meeting (see Attachment H)
- Social media outreach (see Attachment FRP4 Social Media Plan 2023)

Outreach Projects that were not implemented

At this time, the dam mailer has not been implemented (OP#6). The Committee thought that the dam protection area mailer should be prepared in concert with SAFCA and the City of Sacramento. The tone of the message should be congratulatory for the huge effort in improving flood control while explaining the residual risk and encouraging flood insurance.

Table 10 - Stakeholder Projects (see Attachment T10)

In addition to and in partnership with the Sacramento County Department of Water Resources, numerous other stakeholders have a sincere interest in the same goals. Table 10 lists fifteen

(OP #16 to OP #30) other stakeholders and their projects that have messages that relate to this PPI. The implementation, status, and recommendations can be found in the table.

The Committee suggested that Water Resources should provide the handout (Attachment H) to each of these partners as they consider their outreach efforts for the coming storm season.

Other Public Information Initiatives

Table 11 - Crossover Activities (see Attachment T11)

Six CRS activities have a requirement for publicity of a service or regulation. The affected activities are:

- OP7 Activity 320 (Map Information Service) explaining map information to the public
 - Activity 370 (Technical assistance) advising people who have questions about flood insurance
- O10 Activity 350 (WEB) identify how the credited element worked, how effective it was estimated to be, and what changes were recommended for improving its effectiveness
- OP11 Activity 360 (Flood Protection Assistance) technical assistance on property protection
- OP12 Activity 370 (Coverage Improvement Plan) one project each year that demonstrates that the community's elected leadership encourages people to purchase or increase their flood insurance coverage
- OP14 Activity 370 (Flood Insurance Promotion) technical assistance on flood insurance
- OP13 Activity 540 (Drainage System Maintenance) stream dumping regulations
- OP 7, 11, 14 Activity 620 (Levees) discussion of flood insurance

The PPI Committee examined other public information activities in addition to outreach projects as recommended by the CRS guidance manual.

It is important that property owners understand the flood hazard that could affect their property and the chance of that happening and the extent of damage that could occur. Next, they should consider their tolerance for that risk and how to mitigate the risk. Of course, flood insurance is an important component of mitigation so a property owner or tenant can recover after a flood.

Simple equation: hazard x probability = risk

Example: if there is a 5 percent chance of \$50,000 in damage, the risk could simply be expressed as \$2,500 per year.

But, this is not the entire story because of the noncyclical nature of weather patterns.

Crossover activities, Table 11, are the various ways that the County, Realtors, emergency managers, insurance agents, and media work to help us understand flood risk. Table 11 outlines which outreach project it is closely related to, the element for credit, action required, and schedule.

The PPI Committee examined other public information activities in addition to outreach projects as recommended by the CRS guidance manual. This table outlines which CRS outreach activity and element it is closely related to, status, recommended action and schedule.

Flood Response Preparations

Every storm is different and affects people and properties in different ways. Sometimes it can become a flood emergency, thus, there is great value in drafting messages ahead of time so that they can be edited and disbursed on short notice. Table 12 lists the County's flood response preparation and the messaging in each outreach effort.

The PPI Committee recognizes that occasionally various forms of media can quickly spin up a story and it is important to control the message so that people can take necessary actions.

Table 12 - Flood Response Preparation							
FRP#	Flood Response Preparation	# of flood related topics					
1	Media kit with background information for reporters	Message: 1-6, 8					
2	Radio public service announcement	Message: 2, 4, 9					
3	Handouts on grant programs	Message: 4					
4	Social media plan	Message: 1, 2, 4, 8, 9					
5	Press release	Message: 8, 9					

 Table 12 – Flood Response (see Attachment T8)

The listed FRP numbers in Table 12 are as follows:

- 1. Media Kit 2023 (Attachment FRP1)
- 2. Radio and TV Ads 2023 (Attachment FRP2)
- 3. Handouts on grant programs sample letters 2023 (Attachment FRP3, 3a, 3b)
- 4. Social Media Plan 2023 (Attachment FRP4)
- 5. Press Release 2023 (Attachment FRP5)

Annual Evaluation Update

The PPI Committee meets twice a year to evaluate the Plan and incorporate any needed revisions. The evaluation covers:

- A review of the projects that were completed
- Progress towards the desired outcomes
- Recommendations regarding projects not completed
- Changes in the target audiences
- Review of FRP material (current and appropriate)

Staff has incorporated recommendations made by the committee. The PPI Annual Evaluation Report will be submitted to the Board of Supervisors for review and as part of the County's cycle verification package to the Community Rating System.

Additional Outreach Discussion (Projects not on Tables)

The following activities do not show up, in the tables herein:

- High-water Jamboree October 21, 2023
- Flood Preparedness Week (typically during the last full week of October)
- Local Hazard Mitigation Plan posted at <u>www.StormReady.org</u>
- American River, Folsom Dam this should be a future project
- Delta Flood Risk Reduction Plans posted at <u>www.StormReady.org</u>
- FEMA Grants The County Floodplain Management staff are actively mitigating flood risk by utilizing grant funds
- Beach Stone Lake Flood Risk Reduction Program

Levee Accreditation

There are 500 miles of levees in the County of Sacramento. Currently, no reach of levee is certified.

In 2005 FEMA issued a memorandum to its floodplain mapping staff reminding them of the requirements of code of federal regulations 44 CFR 65.10, which outlines the requirements of levee certification. In July 2006, the US Army Corps of Engineers sent a letter to Sacramento Area Flood Control Agency stating that they could no longer stand behind their levee certification. FEMA has offered a grace period allowing time to complete the urban flood protection projects including improvements to Folsom Dam and levees on the American River, the Sacramento River, those levees protecting Natomas and the urban creeks in the City of Sacramento.

The Delta areas of Hood, Courtland, and Walnut Grove were not allowed a grace period because there is no plan to bring the 'rural' levees up to federal standard. Large areas of deep floodplain were mapped by FEMA effective August 2012.

Sacramento County received a grant from the California Department of Water Resources and with GEI Consultants developed flood risk reduction studies for the Delta legacy communities of Hood, Courtland, Locke and Walnut Grove. These studies looked at structural and non-structural measures (posted at <u>www.StormReady.org</u>). Ideas in the studies include:

- 1. What if the state government and the southern CA water users would value their water supply and invest in improving the levees that convey that water south?
- 2. What if the towns of Courtland and Walnut Grove (on Grand Island) would construct flood fight roads and acquire flood fight materials such as Muscle Wall and/or Tiger Dam that could be employed should a levee break?
- 3. What if Hood property owners would mitigate flood risk by raising houses?
- 4. What if Locke would construct a ring levee around the back of the town?
- 5. What if all of these communities would form a geologic hazard abatement district (GHAD) to help fund these flood risk reduction?
- 6. What if the GHAD could ensure a nominal amount of flood insurance for every property?

Adoption

The original document was adopted by Resolution #2015-0864 on November 10, 2015, as part of the resolution to continue participation in the National Flood Insurance Programs Community Rating System. This PPI review will be provided to management and elected supervisors of Sacramento County and will be posted on the Internet.

Attachments

- ATT FRP1 Media Kit 2023
- ATT FRP2 Radio and TV Ads 2023
- ATT FRP3 (a,b) Handouts on grant programs sample letters 2023
- ATT FRP4 Social Media Plan 2023
- ATT FRP5 Press Release 2023
- ATT H Handout and Talking Points for Public Meetings
- ATT MA PPI Committee Meeting Agenda 9/27/2023
- ATT M PPI Meeting Minutes 9/27/2023
- ATT T8 Desired Outcomes
- ATT T9 Sacramento County Projects
- ATT T10 Stakeholder Projects
- ATT T11 Crossover Activities

Media Resource

ATT FRP1

Sacramento County Stormwater Utility (Drainage)

The Department of Water Resources is the organization primarily responsible for drainage and flood control within the urbanized and urbanizing portions of unincorporated Sacramento County. The drainage and flood control system operated and maintained by Sacramento County consists of 1,443 miles of storm drain pipe, 400 miles of creeks and open channels, 33 pump stations, and 18 detention basins. Municipalities, local reclamation, and flood control districts provide additional drainage and flood control services within their jurisdictions.

Our mission is to protect the community and its waterways:

- through sound planning, construction, repair, and improvement of drainage and flood control systems
- monitoring pollutants in local creeks to protect the water quality
- educating the community on ways to keep creeks and rivers pollution free

In the event of severe flooding, we work with the Sacramento County Office of Emergency Services (OES) to decide is the situation progressed to the point where affected resident may need to evacuate. Evacuation orders will come only from (OES).

We also work with the Sacramento Area Flood Control Agency (SAFCA) in the development and implementation of regional flood control projects and revisions to floodplain mapping. For detailed information, please see <u>www.StormReady.org</u>.

Media Contact Matt Robinson 916-874-4517 (o); 916-591-2292 (c) robinsonma@saccounty.gov

SACRAMENTO COUNTY SANDBAG INFORMATION

Sacramento County opens three (3) sandbag distribution sites in November to allow residents in flood prone areas to discard their old sandbags and replace them with new ones. The locations are Branch Center (3847 Branch Center Rd.), the Orangevale Community Center (6826 Hazel Ave.), and Westside Park (6555 West 2nd St.) More locations may open depending on the severity of future storms and the potential of flooding. Those extra sites may also close after a storm passes.

Except for the two dedicated sites, the county does not open sandbag sites during short duration or routine storm events that are typical for Sacramento. Due to the lead-time needed to get sites operational it is not effective to open sandbag sites during most storms. By the time the sandbag distribution sites are operational, most storms will have passed, and any localized flooding will have already occurred. In fact, if your property has a history of flooding or recurring standing water each year (such as water building up at the garage or back patio for example), you are encouraged to get sandbags in advance of the rainy season when Branch Center or Orangevale first open.

Sacramento County's sandbag sites are self-serve. Bags and sand are available at each location, but you must bring your own shovel. Sites not operated by the County of Sacramento are intended for use by residents of the jurisdiction operating the site. For example, the sandbag sites operated by the City of Citrus Heights are intended for use by the residents of Citrus Heights, etc.

Please go to www.StormReady.org for the status of each Sacramento County managed sandbag site.

Name	Location
County Branch Center	3847 Branch Center Rd.
	Sacramento CA 95827
Jean Harvie Senior Citizen &	14273 River Rd. Walnut Grove CA
Community Center	95690
Jose P. Rizal Community Center	7320 Florin Mall Dr. Sacramento
	CA 95823
Orangevale Community Center	6826 Hazel Ave. Orangevale CA
	95662
Point Pleasant United Methodist	3329 Point Pleasant Rd. Elk Grove
Church	CA 95757
Sacramento Metropolitan Fire	2200 Park Towne Cir. Sacramento
Station #106	CA 95825
Sacramento Metropolitan Fire	7776 Excelsior Rd. Sacramento
Station #55	CA 95829
Westside Park	6555 West 2nd St. Rio Linda CA
	95673
Wilton Fire Station	10661 Alta Mesa Rd Wilton CA
	95693

Sandbag Locations

ATT FRP1 Sacramento County Rainfall and Stream Level Information System Tutorial

Sacramento County's online Rainfall and Stream Level Information System -- also known as the ALERT (Automated Local Evaluation in Real Time) System -- provides rainfall, stream level and weather information throughout the Sacramento County region. This tutorial is designed to aid users in navigating the ALERT System website to find information pertinent to their specific area of interest.

The Home Page

The ALERT System is accessed through <u>www.SacFlood.org</u>. Links to the most frequently accessed reports appear on the home page under the following headings as shown below. Most users will find what they need just using links under these two headings alone.

Stream Level Summaries

Rainfall Summaries

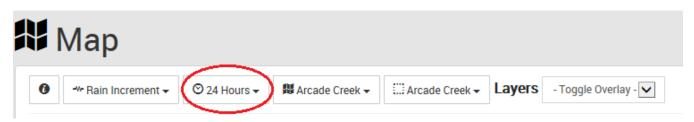
For additional information regarding these reports, see the **STREAM LEVELS** and **RAINFALL TOTALS** sections below within this document.

Links to area specific maps appear under the following headings as shown below.

Stream Level Maps

Rainfall Maps

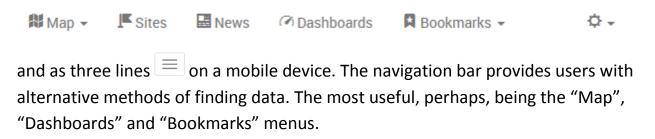
These summaries and maps are organized by watershed to make it easy to find your area of interest. Each of the "Rainfall Maps" default to show the total rainfall for the most recent 24 hours, but can be changed to show different durations by selecting a different time interval using the pull down filters at the top of the map as shown in the figure below.



At the bottom of the home page in the "For Your Information" section, you will find external links to additional sources of data. From the "Water Resources" link, residents can find a variety of flood preparedness information. The "California Data Exchange Center" is another source for hydrologic data. And the "California Nevada River Forecast Center" provides river and precipitation forecasts for the Sacramento region.

The Navigation Bar

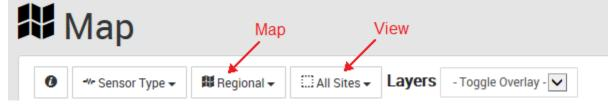
Near the top of the home page, below the Sacramento County ALERT System logo, is the navigation bar which looks like the image below on standard computers,



Мар

There are two options under the "Map" pull-down menu: "Map" and "Pan and Zoom".

 The "Map" option links to static maps. These are the same maps available under the "Stream Level Maps" and "Rainfall Maps" headings on the home page. The user can focus on particular areas of interest, or gauge types, etc., by using the filters "Sensor Type", "Map" and "View" at the top of the page (see image below). "Views" are subsets of gauge sites grouped by either watershed (i.e. Arcade Creek, Dry Creek, etc.), or operating agency (i.e. Sacramento County, City of Sacramento, etc.), or data source (i.e. ALERT, ALERT2, CDEC, etc.).



The "Pan and Zoom" option links to a zoomable map that has the same "Sensor Type" and "View" filter options as the static maps, located at the bottom of the screen. Additionally, different basemaps can be selected, such as satellite imagery, and radar can be overlain on the map. The "Sensor Type", "View", "Basemap" and "Overlay" filters appear at the bottom of the "Pan and Zoom" map and look like the image below.

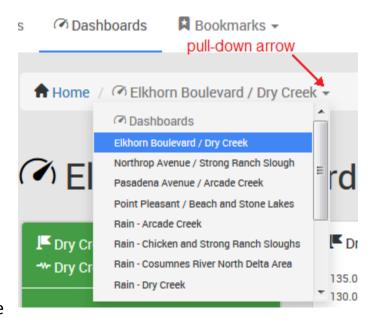
---- Type 🔺 🛄 View 🔺 👪 Basemap 🔺 📚 Overlays 🔺

Sites

Selecting "Sites" from the navigation bar takes you to a list of all data collection sites available on the ALERT system website. This list is mostly useful if you know the name of the site that you are interested in. Filter options are the same as for maps. If you filter based on sensor type you will get a list of the most recent reading.

Dashboards

A dashboard is a visual display of the critical information and sensor data needed to understand and assess the flood risk for a particular hot spot (a "hot spot" is an area that has a history of flooding and/or is susceptible to flooding) or watershed. Rain dashboards group rain sensors by watershed and provide frequency estimates during periods of intense rainfall. To view a dashboard, select "Dashboards" from the navigation bar. The default dashboard will load. To view different dashboards, select the



pull-down arrow next to the name of the loaded dashboard to bring up a list of available dashboards. Select the desired dashboard from the list.

Bookmarks

🛿 Bookmarks 🚽

Shared

Stream Levels Rainfall Totals Sandbag Information Detailed Forecast Precipitation Forecast NWS River Forecasts From the Bookmarks pull-down menu on the navigation bar at the top of the page, users can access additional information as explained below.

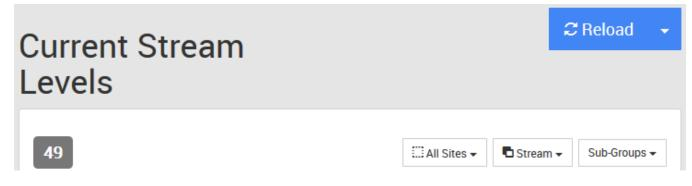
STREAM LEVELS

Selecting "Stream Levels" takes you to the same summaries available under the "Stream Level Summaries" heading on the home page. This information is of particular interest for residents if you live near a stream. The user can filter sensor data for specific areas by selecting their area of interest from

the "Sub-Groups" pull-down menu (see below). Monitor stage indicates there is a

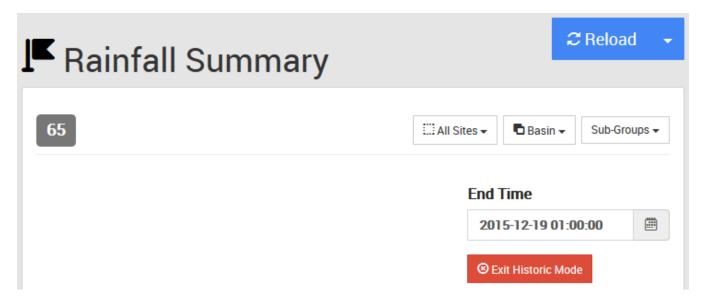
significant rise in the creek level. When a stream reaches monitor stage, the level in the monitor stage column will be highlighted. If the water level continues to rise, the stream can potentially reach flood stage. When a stream reaches flood stage, the level in the flood stage column will be highlighted. Graphs and other detailed information can be accessed by clicking on the "Site" or "Sensor" name for a specific stream.

ATT FRP1



RAINFALL TOTALS

Selecting "Rainfall Totals" from the Bookmarks menu takes you to the same summaries available under the "Rainfall Summaries" heading on the home page. This report gives rainfall information in increments of time ranging from 15 minutes to 24 hours. Like the "Stream Levels" page, the user can filter sensor data for specific areas by selecting their area of interest from the "Sub-Groups" pull-down menu (see below).



An additional useful feature of the "Rainfall Summary" report is the ability to view summary data for prior time periods. Edit the "End Time" below the filter pull-down menus to view past data. Click the red "Exit Historic Mode" box to return to viewing the most current data.

SANDBAG INFORMATION

The link to sandbag information is very important to any resident living near a stream or those that have experienced flooding in the past. –It's important to note that all storm events are unique and any property can experience flooding. The sandbag site table displays all sites, county operated sites and/or non-county operated sites. The status column indicates if a county operated site is open or closed and provides contact information for non-county sites. If you are not sure which site is nearest your property, you can find the sites on the map link.

DETAILED FORECAST

The Detailed Forecast links to a 7-day National Weather Service weather forecast for the Sacramento area.

PRECIPITATION FORECAST

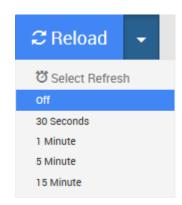
The National Oceanic and Atmospheric Administration link provides 6-day rainfall predictions by time increment and by geographic location.

NWS RIVER FORECAST

The California Nevada River Forecast Center collects rainfall and flow data from a variety of sources and uses the information to make 5-day forecasts of select river locations. When the user clicks on a location, data relative to river forecast elevation will appear for specific sensor sites.

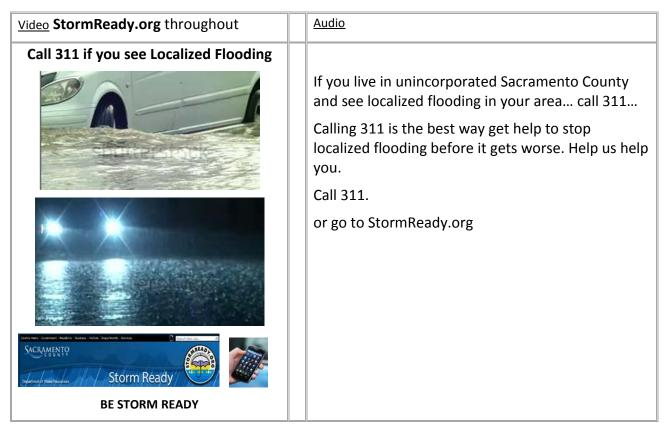
A word regarding "Reload"

Pages that display data do not automatically refresh as data is added to the database. Most pages include a blue button labeled "Reload" near the top of the page that can be used to refresh the page with current data. Additionally, if you wish to keep a particular page open in your browser, you can select an automatic refresh rate by using the pull-down menu next to the blue "Reload" button. Timed signals are sent approximately once an hour. But during active rainy periods, data will appear in the database within 2 to 5 minutes of when it is observed.

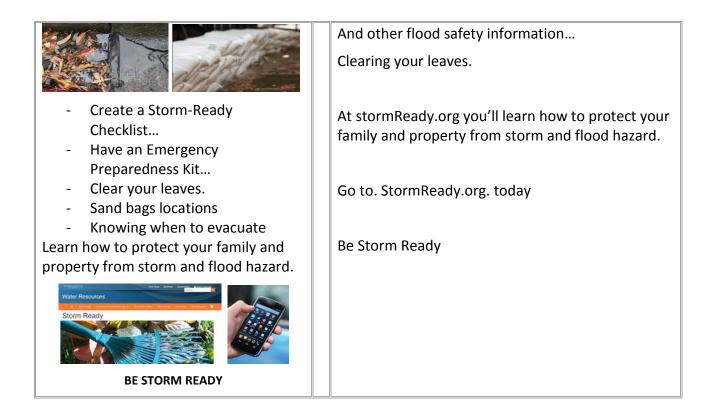


Stormready 2023/2024

τν



Video StormReady.org throughout	Audio
	Just last winter Sacramento County experienced weather like we haven't seen in a long time.
Call or other Sources Values Values Constraints International Valu	Before the next storm hits Be storm ready this year by going to StormReady.org to do things like
Emergency Handward Ha	make a Storm-Ready Checklist create an Emergency Preparedness Kit Find the nearest sand bags location.



Radio

Department of Water Resources Flood Insurance : 15 script

"With all the recent storms, don't get caught without protection. For peace of mind, be prepared and get flood insurance today. It takes 30 days for a flood insurance policy to take affect. Visit flood ready dot org or flood smart dot gov.

Disclaimer (read fast) This message is brought to you by the Sacramento County Storm Water Utility."

Department of Water Resources Sandbag Locations :15 script

"Are you storm ready this coming winter? Did you know that by clearing storm drains and raking up leaves you can prevent street flooding? To find out where Sacramento County has opened free sandbag locations go to storm ready dot org."

Disclaimer (read fast) This message is brought to you by the Sacramento County Storm Water Utility.

Department of Water Resources Localized Flooding Help : 15 script

"Are you storm ready? Did you know that clogged drains are the number one cause for localized flooding? Do your part to keep drains clear by raking and disposing of your leaves and debris. Report localized flooding by dialing 3-1-1.

Disclaimer (read fast) This message is brought to you by the Sacramento County Storm Water Utility."

Department of Water Resources Matt Satow Director



Divisions Water Supply Drainage Administrative Services/Finance

County of Sacramento

Owner Address City State Zip

Subject: Address

Homeowner:

Sacramento County Department of Water Resources (DWR) will be submitting a hazard mitigation grant application notice of intent on DATE, for a 20XX grant. The subject property is at risk of flooding and may qualify for a home elevation project; that is, lifting the house so that it is safely above the flood hazard of NAMED Creek. To learn more about your flood risk please feel free to contact us.

DATE

The grant program is designed to reduce loss exposure to the insurer (the federal government). Congress made some changed to the National Flood Insurance Program beginning in 2012 and you may have noticed significant increases to your flood insurance premiums. Among other reasons, the increasing cost of insurance is meant to encourage people to mitigate the flood risk.

Flood risk is based on elevation. DWR may have elevation information on file for your home, or staff can direct you to obtaining that information.

If you think you might be interested in elevating your home safely above the flood hazard, please return the attached notice of interest form to me.

Also, any substantial improvement of an existing structure in a flood hazard area must be constructed at least 18 inches above the flood hazard elevation. Please build responsibly in or near a floodplain.

Sincerely,

Kevin Siu, P.E. County of Sacramento - Department of Water Resources <u>siuk@saccounty.gov</u>

> 827 7th Street, Room 301, Sacramento, CA 95814 Office (916) 874-6851 | www.waterresources.saccounty.gov

Department of Water Resources Matt Satow Director



Divisions Water Supply Drainage Administrative Services/Finance

County of Sacramento

<mark>DATE</mark>

Owner Address City State Zip

Subject: FEMA House Elevation Grant

Homeowner:

As you've requested, the County of Sacramento Department of Water Resources applied for a FEMA grant to elevate your home at ADDRESS and recently received notice of grant funding approval for your project.

The FEMA grant pays 75 percent of the eligible cost and the owner is responsible for the remaining 25 percent. If your household qualifies as low income based on taxable income and number of people in the household, you might qualify for additional financial assistance for your house raise project. Search California HCD income limits.

Time is of the essence. This grant has limited time and money available. Please contact me and/or Eugene Balinski at <u>balinskie@saccounty.gov</u> to begin this home elevation process.

Sincerely,

Kevin Siu, P.E. County of Sacramento - Department of Water Resources siuk@saccounty.gov

Department of Water Resources Matt Satow Director



Divisions Water Supply Drainage Administrative Services/Finance

County of Sacramento

<mark>DATE</mark>

Owner Address City State Zip

Subject: FEMA House Elevation Grant

Homeowner:

As you've requested, the County of Sacramento Department of Water Resources applied for a FEMA grant to elevate your home at ADDRESS and recently received notice of grant funding approval for your project.

The FEMA grant pays 75 percent of the eligible cost and the owner is responsible for the remaining 25 percent. If your household qualifies as low income based on taxable income and number of people in the household, you might qualify for additional financial assistance for your house raise project. Search California HCD income limits.

Time is of the essence. This grant has limited time and money available. Please contact me and/or Eugene Balinski at <u>balinskie@saccounty.gov</u> to begin this home elevation process.

Sincerely,

Kevin Siu, P.E. County of Sacramento - Department of Water Resources siuk@saccounty.gov

	Sacramento County Social Media Plan							
Run Schedule/Triggers	Subject with URL	Website	Author	Can it be Prescheduled?	Twitter	Facebook		
As required	Know your flood risk	www.StormReady.org	Matt Robinson	Yes	For flooding call 3-1-1.	If you are experiencing neighborhood flooding, please call 3-1-1.		
As required	Insure your property	www.StormReady.org	Matt Robinson	Yes	Do you quality for a low-cost low-risk flood insurance policy? Visit stormready.org for details. It takes 30 days for a policy to take offect	Do you qualify for a low- cost low-risk flood insurance policy? Visit stormready.org for details. It takes 30 days for a policy to take effect.		
As required	Prepare for the storm	www.StormReady.org	Matt Robinson	Yes	Check www.StormReady.org /ALERT for the flood levels of local streams.	Do you live near a creek? You can monitor the level of neighborhood waterways on www. StormReady.org/ALERT.		
Start November 1/Run once a month or before a storm hits	Protect your property; rake your leaves	www.StormReady.org	Matt Robinson	Yes	Four Sacramento County operated sandbag sites are open.	Four Sacramento County operated sandbag sites are open.		
As required	Call 3-1-1 to report flooding	www.StormReady.org	Matt Robinson	Yes	Sacramento is experiencing high intensity srorms. For up-to-date information, monitor local television and radio stations.	Sacramento is experiencing high intensity srorms. For up- to-date information, monitor local television and radio stations. Always have a battery- powerd radio in your emergency kit.		

_ ∧ =	FT.	n	
A		R	Ρ4
1		 • •	- -

Date	FB /	Post	Graphic
to	Т		Y/N
Post			

1.	10/10	T/FB	Remember – Only rain down the drain	Y
2.	10/12	T/FB	What do you call the curbside opening that collects water from streets? Gutter? Catch basin? Storm Drain System? http://tinyurl.com/zl2z2xe	Y
3.	10/15	T/FB	Learn more about the quality of your neighborhood drinking water. http://tinyurl.com/zuglfgn	Y
4.	10/17	T/FB	Storm drainage problems are frequently caused by debris blocking water flow. Rake, sweep, & remove debris from the drain inlets.	Y
5.	10/19	T/FB	Flood concerns: Receive emergency alert information on your phone or email. www.Sacramento-Alert.org	Y
6.	10/21	T/FB	On a typical summer day a million gallons of water goes through Sac County's drainage system. During Heavy rains? About a billion gallons.	Y
7.	10/26	T/FB	First flush: The 1st big rain after an extended dry period. Learn more how this affects creeks & rivers. http://tinyurl.com/zl2z2xe	Y
8.	10/27	T/FB	Rake your leaves and prevent localized flooding by keeping storm drains clear for early winter storms.	Y
9.	10/28	F	Sacramento County's Stormwater Utility will open sandbag sites on November 1. The sites are self-service. We supply the sand and bags.	Y
10.	11/1	FB	 Three (3) sandbag sites are open today for residents of the Sacramento County Stormwater Utility: 1. Orangevale Community Center at 6826 Hazel Avenue 2. County Branch Center at 3847 Branch Center Road 3. Westside Park at 6555 W. 2nd Street in Rio Linda Remember to bring your own shovel. The sites are self-serve. For more information, please see www.stormready.org. 	Y
11.	11/1	Т	3 Sac County sandbag sites are open today: http://tinyurl.com/jryojgh. Remember to bring a shovel. All sites are self-serve & 20-bag limit.	Y
12.	11/2	T/FB	Remember to turn off your landscape irrigation as state regulations restrict watering within 48 hours of measurable rainfall.	Y
13.	11/3	T/FB	Want to learn more about our region's flood history? http://tinyurl.com/hxuxhml	Ν
14.	11/7	T/FB	Sand bags are limited to 20 per Sac County	Y

	PD	Λ
AL		4

Date	FB /	Post	Graphic
to	Т		Y/N
Post			

			Stormwater Utility customer. An average passenger	
			vehicle will hold nor more than 20 sand bags.	
15.	11/11	T/FB	Just a few inches of water from a flood can cause tens of thousands of dollars in damage. Buy your flood insurance now!	Y
16.	11/14	T/FB	Find out how we are partnering with cities & districts to update the countywide Local Hazard Mitigation Plan. http://tinyurl.com/hq7ye5l	Y
17.	11/14	T/FB	Take our survey: What do you think are Sacramento County's biggest natural hazard risks: #flood, #quake, #drought? http://tinyurl.com/hagw7tc	Y
18.	11/22	T/FB	Remember: Flood Watch = Be Aware. Flood Warning = Take Action.	Ν
19.	12/9	T/FB	Find out your escape route if there's flooding: http://tinyurl.com/gt7hzz2	Ν
20.	12/9	T/FB	Learn more about the flood mitigation efforts in the Beach Stone Lakes area. http://tinyurl.com/hpoglkg	Ν
21.	12/12	T/FB	Do you qualify for a low-cost low-risk flood insurance policy? http://tinyurl.com/jafdwu4	Ν
22.	12/15	T/FB	Looking for maps of the Sac County 100-year floodplain, creeks or evacuation routes? http://tinyurl.com/ha2nxe9	Y
23.	12/18	T/FB	Want to see a map of the creeks in Sacramento County? http://tinyurl.com/hoyxtme	Yx
24.	12/19	T/FB	Use the ALERT system during heavy storms to monitor rising stream levels in your area. https://www.sacflood.org/home.php	Ν
25.	1/2	T/FB	Learn the four steps to flood safety. http://tinyurl.com/zxx4d26	Ν
26.	1/6	T/FB	Do you live in a flood zone? Check www.stormready.org and click on Flood Zone Information.	Ν
27.			Turn Around, Don't Drown. During floods, more people are trapped and die in their vehicles than anywhere else.	
			Creek and Stream Monitor and Flood Warnings	
			The approaching storms could see a quick rise in Sacramento County creeks and streams. Follow the levels of those near you at www.sacflood.org	
			Dry Creek near Downstream Pump Station 15 has reached the 29.4 ft monitor stage. Flood stage is 40.5 ft. Follow at http://www.sacflood.org	

A	ГТ	FF	R P	4

			,,,,,,,,,,,,,,,,,,,,,,,,,,,,,,,,,,,,,,,	
D	ate	FB /	Post	Graphic
to	c	Т		Y/N
Р	ost			

	1
The Mokelumne River at Bensons Ferry has reached	
12.0 ft Monitor Stage. Flood stage is 17.0 ft. Follow at	
http://www.sacflood.org	
Arcade Creek at ARC sensor has reached the flood	
stage of 76.34 ft. Follow at http://sacflood.org .	
Arcade Creek at ARC sensor has reached monitor stage	
of 74.81 ft. Flood stage is 76.34ft. Follow at	
http://www.sacflood.org Follow at http://sacflood.org	
Use the ALERT system during heavy storms to monitor	
rising stream levels in your area.	
https://sacflood.org/home.php	
Morrison Creek at Florin Road has reached the 19.5 ft	
monitor stage. Flood stage is 20.5 ft. Follow at	
http://sacflood.org	
Dry Creek Bypass at Elkhorn has reached the 44.4 ft	
monitor stage. Flood stage is 45.6 ft. Follow at	
http://sacflood.org	
Eagles Nest Road bounded by Jackson Highway &	
Sunrise Boulevard is closed due to road flooding. Sign	
up to receive road closure information at:	
https://tinyurl.com/y3okc7p6	
Arcade Creek at ARC has reached the monitor stage of	
74.81 ft. Flood stage is 76.34 ft. Follow at	
http://sacflood.org.	
The Cosumnes River at Michigan Bar has reached the 7	
ft monitor stage. Flood stage is 12 ft. Follow at	
http://sacflood.org	
Dry Creek West branch at Elkhorn has reached the	
44.9 ft monitor stage. Flood stage is 45.9 ft. Follow	
at http://sacflood.org	
Dry Creek East branch at Elkhorn has reached the 48.9	
ft monitor stage. Flood stage is 49.9 ft. Follow at	
http://sacflood.org.	
Dry Creek East branch at Elkhorn has reached the	
flood stage at 45.6 ft. Follow at http://sacflood.org	
Arcade Creek at ARC sensor has reached the flood	
stage of 76.357 ft.	
-	
Follow at http://sacflood.org.	
Cripple Creek at Sunrise sensor has reached monitor	
stage of 152.74 ft. Flood stage is 155.10 ft. Follow at	
http://www.sacflood.org	
Arcade Creek at Pasadena Avenue sensor has reached	

_ ∧ =	FT.	n	
A		R	Ρ4
1		 • •	- -

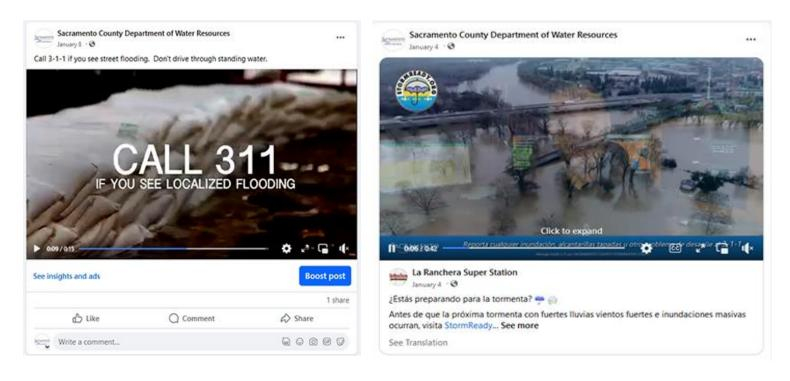
Date to	FB / T	Post	Graphic Y/N
Post			

monitor stage of 73.60 ft. Flood stage is 76.18 ft.Follow at http://www.sacflood.orgArcade Creek at Watt Avenue sensor has reached monitor stage of 73.60 ft. Flood stage is 76.18 ft.Follow at http://www.sacflood.orgStrong Ranch Slough at Hurley Way sensor has reached monitor stage of 33. 90 ft. Flood stage is 35.90 ft. Follow at http://www.sacflood.org	
Arcade Creek at Watt Avenue sensor has reached monitor stage of 73.60 ft. Flood stage is 76.18 ft. Follow at http://www.sacflood.orgStrong Ranch Slough at Hurley Way sensor has reached monitor stage of 33. 90 ft. Flood stage is	
monitor stage of 73.60 ft. Flood stage is 76.18 ft.Follow at http://www.sacflood.orgStrong Ranch Slough at Hurley Way sensor has reached monitor stage of 33. 90 ft. Flood stage is	
Follow at http://www.sacflood.orgStrong Ranch Slough at Hurley Way sensor has reached monitor stage of 33. 90 ft. Flood stage is	
Strong Ranch Slough at Hurley Way sensor has reached monitor stage of 33. 90 ft. Flood stage is	
reached monitor stage of 33. 90 ft. Flood stage is	
1 35 90 ft Follow at http://www.sacflood.org	
Magpie Creek (Watt Ave., south of Roseville Rd) sensor	
has reached monitor stage of 79.41 ft. Flood stage is	
80.90 ft. Follow at http://www.sacflood.org	
Strong Ranch Slough at Hurley Way sensor has	
reached monitor stage of 33. 90 ft. Flood stage is	
35.90 ft. Follow at http://www.sacflood.org	
Elkhorn Blvd (Dry Creek East Branch) sensor has	
reached monitor stage of 48.90 ft. Flood stage is 49.90	
ft. Follow at http://www.sacflood.org	
Corbel Lane (Chicken Ranch Slough) sensor has	
reached monitor stage of 52.40 ft. Flood stage is 49.90	
ft. Follow at http://www.sacflood.org	
Arcade Creek at Greenback Ln. sensor has reached	
monitor stage of 105.41 ft. Follow at	
http://www.sacflood.org	
Corbel Lane (Chicken Ranch Slough) sensor has	
reached monitor stage of 52.40 ft. Flood stage is 49.90	
ft. Follow at http://www.sacflood.org	
Vernon St. bridge sensor has reached monitor stage of	
119.00 ft. Follow at http://www.sacflood.org	
Downtown (D5) (Dry Creek Branch) sensor has	
reached monitor stage of 31.30 ft. Flood stage is 40.50	
ft. Follow at http://www.sacflood.org	
Arcade Creek at Watt Avenue sensor has reached flood	
stage is 63.40 ft. Follow at http://www.sacflood.org	
Corbel Lane (Chicken Ranch Slough) sensor has	
reached flood stage is 49.90 ft. Follow at	
http://www.sacflood.org	
Elkhorn Blvd (Dry Creek East Branch) sensor has	
reached flood stage is 49.90 ft. Follow at	
http://www.sacflood.org	
Morrison at Beach Lake sensor has reached monitor	
stage of 11.90 ft. Flood stage is 12.90 ft. Follow at	
http://www.sacflood.org	

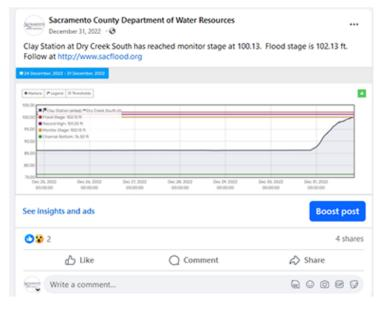
Date	FB /	Post	Graphic
to	1		Y/N
Post			

	Arcade Creek at Pasadena Avenue sensor has reached flood stage is 76.18 ft. Follow at http://www.sacflood.org	

Social Media Examples







Spanish



Be prepared this winter season & don't get caught without protection!

LEARN MORE





¿Estás listo para las tormentas?

Antes que la lluvia llegue... - Haz tu lista en caso de tormenta - Prepara un kit de emergencia - Limpia drenajes, removiendo ojas y residuos - Localiza el lugar mas cercano para bolsas de arena

Recuerda llamar al 3-1-1, o al (916) 875 4311 para reportar problemas de drenaje e inundaciones en el condado de Sacramento.

SACRAMENTO COUNTY STORMWATER UTILITY | DEPARTMENT OF WATER RESOURCES



Hindi

ਤੂਫਾਨ ਲਈ ਤਿਆਰ ਰਹੋ

311 'ਤੇ ਕਾਲ ਕਰੋ ਜੇਕਰ ਤੁਸੀਂ ਸਥਾਨਕ ਹੜ੍ਹ ਦੇਖਦੇ ਹੋ

STORMREADY.ORG



Department of Water Resources Michael Peterson, Director

News Release

November 1, 2023

Contact: Matt Robinson Email: <u>robinsonma@saccounty.gov</u> Phone: 916-591-2292

Three Sandbag Locations Open For Residents In Sac County Flood Prone Areas

Bags and Sand Available For Residents In Unincorporated Areas

Sacramento County, CA: The National Weather Service is forecasting some rivers and streams in Sacramento County may reach flood stage due to the incoming storm. The Sacramento County Department of Water Resources (DWR) wants to remind residents in the unincorporated areas there are three sandbag locations open. These locations have been open since November and are for residents who believe their property will be in danger from the heavy rains resulting in flooding.

Branch Center (3847 Branch Center Rd.)

Orangevale Community Center (6826 Hazel Ave.)

Westside Park (6555 West 2nd St.)

Sacramento County supplies the sand and bags, but residents will need to bring a shovel. There is a 20-bag limit per visit. Residents not living in the unincorporated areas of the County will need to check with their cities for sand bag information. The public can visit <u>www.stormready.net</u> for more information on locations and other flood related topics.

Before the rain falls, residents are also encouraged to clear storm drains of debris to reduce the chance for street flooding. During the storm, residents living near creeks and streams can use the County ALERT system to monitor rising streams in the unincorporated areas. https://sacflood.org/home.php

--END---

ATT H



DEPARTMENT OF WATER RESOURCES Storm Ready Topics

- 1. Know your flood hazard— call Sacramento County's Flood Zone Hotline: (916) 874-7517 or go to www.stormready.org and click flood zone information.
- Get flood insurance before you need it! --Flood insurance policies take 30 days to become effective.
- Talk to your agent- ask them to compare FEMA rate to private flood insurance companies, ask them if an elevation certificate would help your premium rating, and ask about increased deductible.
- 4. Sign up for emergency and warning messages at www.Sacramento-Alert.org
- 5. Go to www.stormready.org to learn more about flood risk, and click on ALERT System to see real time rain and stream gauge information.
- 6. Driving through flood water is dangerous "Turn Around, Don't Drown" is more than a catchy slogan.
- 7. Rake leaves the number one cause of localized flooding is plugged storm drains.
- 8. If flood-fighting is appropriate to keep water out of your building, be prepared with supplies such as sandbags.
- 9. For FEMA flood insurance and flood risk information call 874–6484.
- 10. Build responsibly get a permit.
- 11. Protect natural floodplain functions by keeping streams and ditches clean, do not put trash or chemicals in the gutter, drain, or stream.
- 12. Call 3-1-1 to report flooding, obtain drainage advice, report drainage issues or stream polluters.
- 13. Only rain down the drain (don't dump pollutants such as paint or oil down the drains; it flows to the river)



Program for Public Information & Promotion of Flood Insurance Agenda Location: Conference Call Date: September 27, 2023 Time: 11:00 AM

I. Committee Members / Introductions

Committee Meeting Members/ Attendees

- Kevin Siu County DWR (Floodplain Management Section)
- Matt Robinson County DWR (Public Information Officer)
- Allison Benevento Bender Insurance Solutions (Local Insurance Agent)
- Joyce Dibble Floodplain Resident and Flood Mitigation Participant (Homeowner)
- Kimberly Edwards Woodside HOA Board Member (Homeowner)
- Barbara McGowan Reclamation Districts (Flood Control)
- Brian Messer HUB International (Local Insurance Agent)

Additional Participants

- Eugene Balinski County DWR (Floodplain Management Section)
- Cealleigh Moore Audacy (Media)
- Lonica Magina Floodplain Resident (Realtor)
- Joanne Lane Floodplain Resident (Lender)
- Kathleen Schaefer Office of the California Insurance Commissioner

II. Community Rating System Overview

- III. Flood Insurance/ Risk Rating 2.0
 - Risk Rating 2.0
 - Policy Trends

IV. Program for Public Information - Annual Report

- Report Review
- Tables/ Activities

V. Flood Response Preparation

• Media Kit, Ads, Social Media

VI. Next Meeting

• Date: TBD November 2023

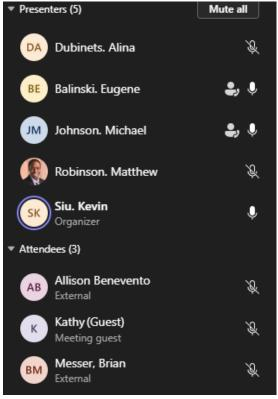
Program for Public Information & Promotion of Flood Insurance

Location: Conference Call Date: September 27, 2023 Time: 11:00 AM PST

Invitees:

Irene.Sabourin@hubinternational.com; allison.benevento@hubinternational.com; cealleigh.moore@audacy.com; seebogierun@aol.com; redibble@gmail.com; email@timhodgson.us; wdeltagigi@aol.com; mora.lonica@gmail.com; jemclea@gmail.com; cclat@frontiernet.net; BMcGowan@dcceng.net; landhsaberin@gmail.com; Olson <s.olson@californiadeltaliving.com>; Stanley6451@gmail.com; kimberlyedwards00@comcast.net; Moreno. Mario <modfromhood@yahoo.com>; kkschaefer@ucdavis.edu; Sloan. Rebecca <SloanR@saccounty.gov>; Nava. Lisa <NavaL@saccounty.gov>; Robinson. Matthew <Robinsonma@saccounty.gov>; Johnson. Michael <johnsonm@saccounty.gov>; Balinski. Eugene <balinskie@saccounty.gov>; Dubinets. Alina <dubinetsa@saccounty.gov>

Attendees:



Discussion:

Discussed an overview of flood insurance data that was provided by FEMA. From a year-over-year comparison of policy change, results show that an overall of 2% change has occurred, and a 15% drop for Sacramento County.

Discussed the challenges the new change in FEMA's Risk Rating 2.0 program poses for Sacramento County's Home Mitigation projects.

Matthew Robinson discussed the public outreach efforts of educating the public about flood insurance and preparing for a flood. Along with the annual newsletters and brochures, a new outreach has been implemented. An advertisement on Asian TV stations will broadcast the importance of preparing for a flood and purchasing flood insurance. This new outreach will reach more languages and a larger audience. Another effort that is being implemented are flood evacuation maps that are now uploaded to the public's websites.

Open Discussion:

No comments were made during open discussion.

ATT T8

Table 8 - Desired Outcomes

Topic # (see above)	Message Used (example)	Desired Outcome	Measurement (PPI committee)	Progress Made? (y/n)
1	Know your flood zone (call, fax, visit, or log on)	Increase in the number of flood insurance policies	Increase in the number of flood insurance policies	No
2	Buy flood insurance now!	Understanding flood risk	Increase number of flood insurance policies	No
3	Sign up for emergency notifications	Community becomes more proactive	New people signing up for emergency notifications	Yes
4	Protect your property; rake your leaves	Responsible community efforts to keep storm drains clear	Decrease number of flood calls due to storm drains blocked by debris.	Yes
5	Get a building permit	Decrease in the number of building permit violations	Reduction in the number of building permit violations	Yes
6	Don't dump	Reduce number of violations	Reduced number of violations	Yes
7	Talk to your insurance agent about flood insurance coverage	Increase in Zone X flood insurance policies	Increase in the number of flood insurance policies	No
8	Call 311 to report flooding	County is made aware of areas where flooding is occurring	Decrease in overall County staff response time	Yes
9	Keep streams and ditches clean	Cleaner waterways	Increased number of participants in creek stewardship	Yes
10	Only rain down the drain	down the drain water enters the storm drain system		Yes

Table 9 - Sacramento County Projects

Organization	OP#	Project	Subject Matter	Frequency	Outreach Classification	Target Audience	Implemented (Y/N)	Date Completed	Status	Recommendations
	1	CUBS Mailer (entire County)	Message: 1, 3-6, 8, 9	Fall	Targeted outreach	All County Residents	Y	Fall each year	Completed	No changes
	2	Direct Mailer-SFHA	Message: 1, 3-6, 8, 9	Fall	Targeted Outreach	Federal Flood Zones	Y	Fall each year	Completed	No changes
	3	Direct Mailer-Local Flood Zones Areas	Message: 1, 3-6, 8, 9	Fall	Targeted Outreach	Local Flood Zones	Y	Fall each year	Completed	No changes
	4	Direct Mailer-Repetitive Loss Areas	Message: 1, 3-6, 8, 9	Fall	Targeted Outreach	Repetitive Loss Areas	Y	Fall each year	Completed	No changes
	5	Levee-Protected Area Mailer		Fall	Targeted Outreach	Areas Protected by Levees	Y	Done by STK	Done by the State on annual basis (see OP19)	No changes
	6	Dam-Protected Area Mailer		N/A	Targeted Outreach	Areas Protected by Dam	Ν	On hold	Design developed, not feasible to do mailing	Re-evaluate in 2025 as SAFCA work wraps up
	7	Map information service (Front Counter)	Message: 3-5	Year-round	General Outreach	All County Residents	Y	Service Provided	Daily Mon to Fri	No changes
Sacramento County	8	Storm Ready Booklet	Message: 1, 3-6, 8	Year-round	Informational Material	All County Residents	Y	Continuous	Used at least 3 times	No changes
Water Resources	9	Storm Drain Stencil	Message: 6	Year-round	General Outreach	All County Residents	Y	Requirement for new installations	Continuous	No changes
Department	10	Storm Ready website [Flood protection information (web)]		Year-round	(Discuss for cross- over)	All County Residents	Y	Review monthly	Review done at least monthly	minor updates
	11	Flood Protection Assistance (advice, visit, financial asstistance advice)		Year-round	(Discuss for cross- over)	All County Residents	Y	On Call	Continuous	No changes
	12	Elected Official-Flood insurance promotion	Message : 1-10	At least once per year	General Outreach	All County Residents	Ν	Fall each yr	Email reminder with Att H	Ask Supervisor for annual meeting
	13	Posting "No Dumping" signs	Message: 6, 8	Year-round	General Outreach	All County Residents	Y	Signs are posted, replace if damaged	Continuous	No changes
	14	Technical (Flood Insurance) Assistance	Message: 1	Year-round	General Outreach	All County Residents	Y	Service provided	Publicize in OP01	No changes
	15	Social Media	Message: 1-5, 7-10	Year-round	General Outreach	All County Residents	Y	Continuous		Aim for consistency and documenting as posts are done

Table 1	able 10 - Stakeholder Projects										
OP#	Organization/Stakeholder	Project	Subject Matter	Frequency	Outreach Classification	Target Audience	Number of times per year	Status	Recommendations		
16	Homeowner's Association	Association meeting	Message: 1-6, 8	Once a year	General Outreach	All County Residents	1	Ongoing efforts conducted by STK	Continue looking for additional meetings Share Attachment H with stakeholder		
17	Effie Yeaw Nature Center	Educational Tours, Website	*has not been scored	Year-round	General Outreach	All County Residents	5+	Many outreach events	Share Attachment H with stakeholder		
18	Sacramento Stormwater Quality Partnership	Events	Message: 6, 9, 10	Year-round	General Outreach	All County Residents	4+	Ongoing efforts conducted by STK	Share Attachment H with stakeholder		
19	Department of Water Resources' (DWR) FloodSAFE California Initiative	Levee Mailer	Message: 1-3, 5, 9	Fall	Targeted Outreach	Areas Protected by Levees	1	Mailers by the State	Share Attachment H with stakeholder		
20	Sacramento Association of Realtors	Member Newsletter	*has not been scored	Year-round	Informational Material	All County Residents	1	By the City of Sacramento	Get copy from City Share Attachment H with stakeholder		
21	Sacramento Area Creeks Council	Tours & Clean-up Event (multiple locations)	Message: 9	April	General Outreach	All County Residents	3	Ongoing efforts conducted by STK	Share Attachment H with stakeholder		
22	U.S. Fish & Wildlife Service (Stone Lakes National Wildlife Refuge)	Tours	Message: 6	Year-round	General Outreach	All County Residents	5+	Ongoing efforts conducted by STK	Share Attachment H with stakeholder		
23	Sacramento County Parks and Recreation District	Dog Waste Stations w/Mutt Mitts	Message: 10	Year-round	General Outreach	All County Residents	1	Ongoing efforts conducted by STK	Share Attachment H with stakeholder		
24	Sacramento Valley Conservancy (Deer Creek Hills)	Tours	Message: 6	Year-round	General Outreach	All County Residents	5+	Ongoing efforts conducted by STK	Share Attachment H with stakeholder		
25	Cosumnes River Preserve	Tours	Message: 6	Year-round	General Outreach	All County Residents	5+	Ongoing efforts conducted by STK	Share Attachment H with stakeholder		
26	Sacramento Splash	Tours	Message: 6	Year-round	General Outreach	All County Residents	5+	Ongoing efforts conducted by STK	Share Attachment H with stakeholder		
27	American River Flood Control District	Public Meetings, Mailer	Message: 1, 2, 4, 6	Year-round	Informational Material	SFHA residents along American River	2	They also do an annual mailer.	Reach out to the district Share Attachment H with stakeholder		
28	Water Education Foundation	Tours, Lectures	Message: 1, 4, 5, 6	Year-round	Informational Material	School-Aged Children	5+	Ongoing efforts conducted by STK	Share Attachment H with stakeholder		
29	Sacramento Regional County Sanitation District	Tours	Message: 6, 9, 10	Year-round	General Outreach	All County Residents	5	Ongoing efforts conducted by STK	Share Attachment H with stakeholder		
30	American Red Cross Sierra-Delta Chapter	Trainings, Community Events, Social Media Messaging, Website, Telephone/ Tablet Applications	Message: 1-3	Year-round	General Outreach	All County Residents	3	Ongoing efforts conducted by STK	Share Attachment H with stakeholder		

ATT T10

Table 11 - Crossov	er Activities					
	Element	Discussion/Review	Status	Recommendation /Action	Schedule	
OP 7	320 MI	Map information service	Front Counter service	No changes recommended	NA	
OP20	340 DFH	The PPI states that real estate agents' should (or have agreed to) advise house hunters about the flood hazard	City of Sacramento developed 2 handouts for this and coordinated information with	The brochures are still current	Continut to	
	The PPI states that real estate agents 340 REB should give house hunters a REB brochure		County staff		hand out	
		The website covers the following additional topics that are listed in the PPI:	Seasonal messaging			
	350 WEB1	 Flood insurance is available and encouraged for all properties. 	Fall Message	No changes recommended	NA	
		8. Call 311 to report flooding	Winter Message			
OP10		9. Keep streams and ditches clean	Spring and Summer Message			
		10. Only rain down the drain	Fall Message			
	350 WEB2	The website has the following flood warning, safety, and evacuation information described in the PPI	Inundation and evacuation maps have been done and posted.	No recommended action at this time.	Completed Winter 2017	
	360 PPA	The PPI discusses how the community's property protection service should be conducted	This service is publicized in OP 1-4, 8, and 10	No changes recommended	NA	
OP11	360 PPV	The PPI discusses site visits as part of the community's property protection service	Site vists are conducted and is funded by the Stormwater Utility.	No changes recommended	NA	
	The PPI discusses how the community's 360 FAA financial assistance advisory service should be conducted		Done by Floodplain Manager	No changes recommended	NA	
All OPs with	370 CPI	Projects that will promote flood insurance.	Supervisors regularly make	OP12- 'talking points' for the Supervisor and a handout be	As	
messages 2 or 7; specifically OP12	Message 2	Insure your property	meeting presentations	made available for the	opportunity	
	Message 7	Flood insurance is available and encouraged for all properties.	throughout the community	residents if requested.	arrises	
OP13 540 SDR should/will publicize th		The PPI discusses how the community should/will publicize the stream dumping regulations	Regulations prohibit; signs are posted by creeks/rivers	No changes recommended	NA	